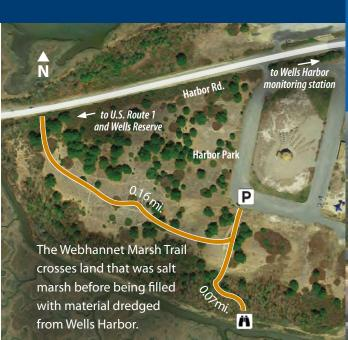


Carson Trail

Rachel Carson National Wildlife Refuge



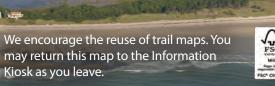
Webhannet Marsh Trail Town of Wells



at laudholm MG|| 2 KG 2 G L A G

To support the Wells Reserve, join Laudholm Trust. wellsreserve.org/join

Trails are open every day from 7am to sunset.



wellsreserve

Kiosk as you leave.

342 Laudholm Farm Road, Wells ME 04090 wellsreserve.org 207-646-1555



Yankee Woodlot Trail

 $\{\tilde{1}\}$

Webhannet

The 2,250-acre Wells National Estuarine Research Reserve is one of 29 sites established across the country for long-term research, education, and conservation. The reserve's Laudholm campus is listed on the National Register of Historic Places.

Site Rules

Wells

- Smoke-free facility
- No dogs or other pets
- Stay on established trails
- No collecting
- Find complete Rules for Public Use on our website. Carson and Webhannet Marsh trail rules differ: obey posted rules.

Enjoy your visit.

wellsreserve.org/trails

Laudholm Campus

to Information Kiosk • Parking Native Plant Border • Saw-whet Owl Trail

Maine Coastal Ecology Center

entrance

Events

Programs

Exhibits • Offices • Research Lab

Teaching

Teaching Lal entrance

Coastal 🔻 Resource

entrance

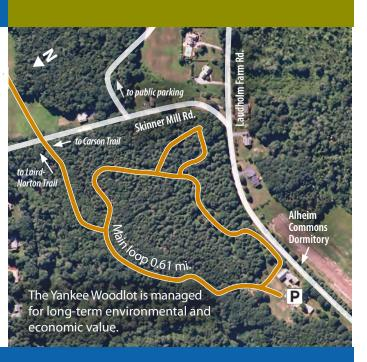
All Seasons

Center

Flagpole

← Gazebo

Visitor Center Shop • Exhibits • Offices



Yankee Woodlot Trail

